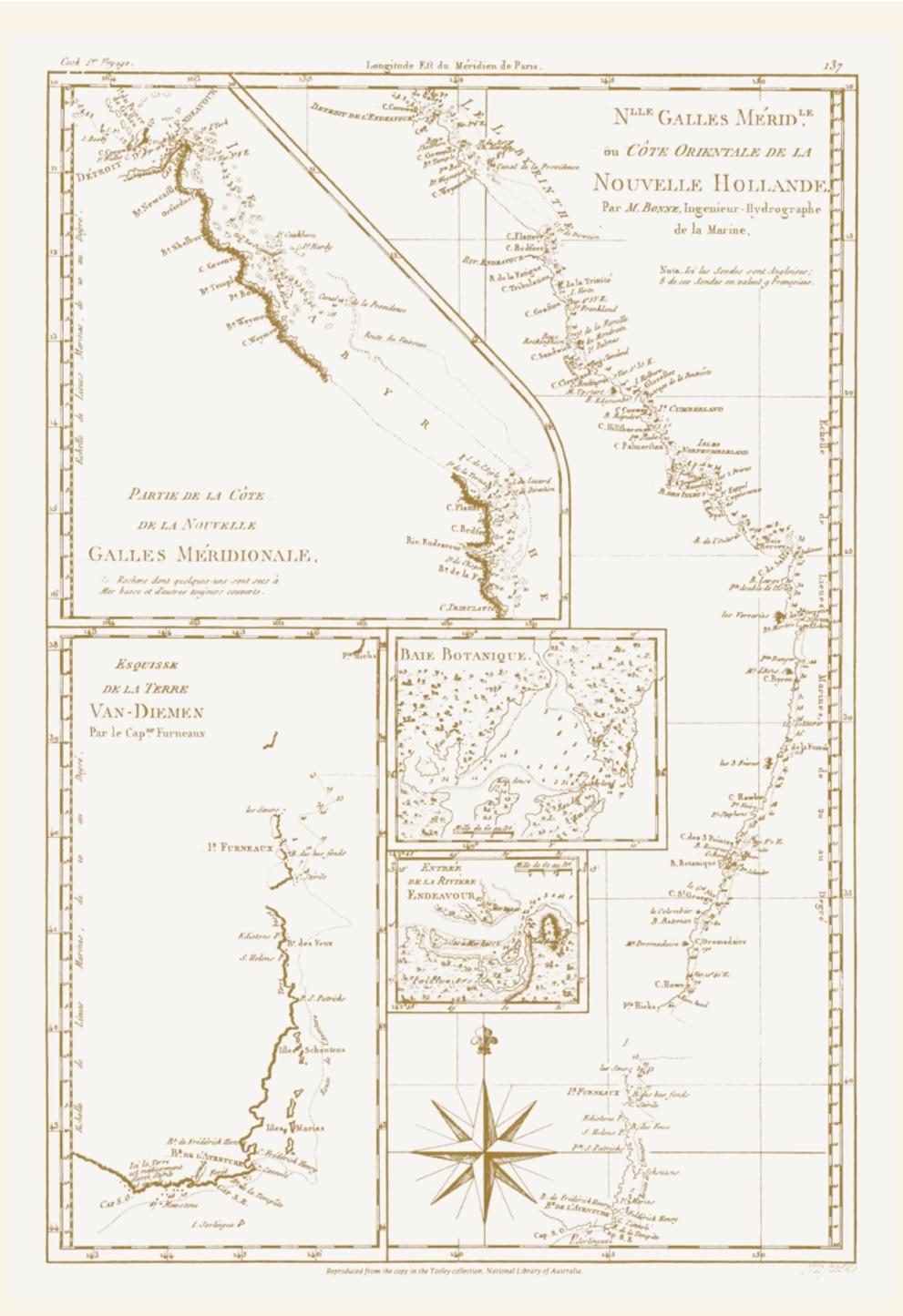
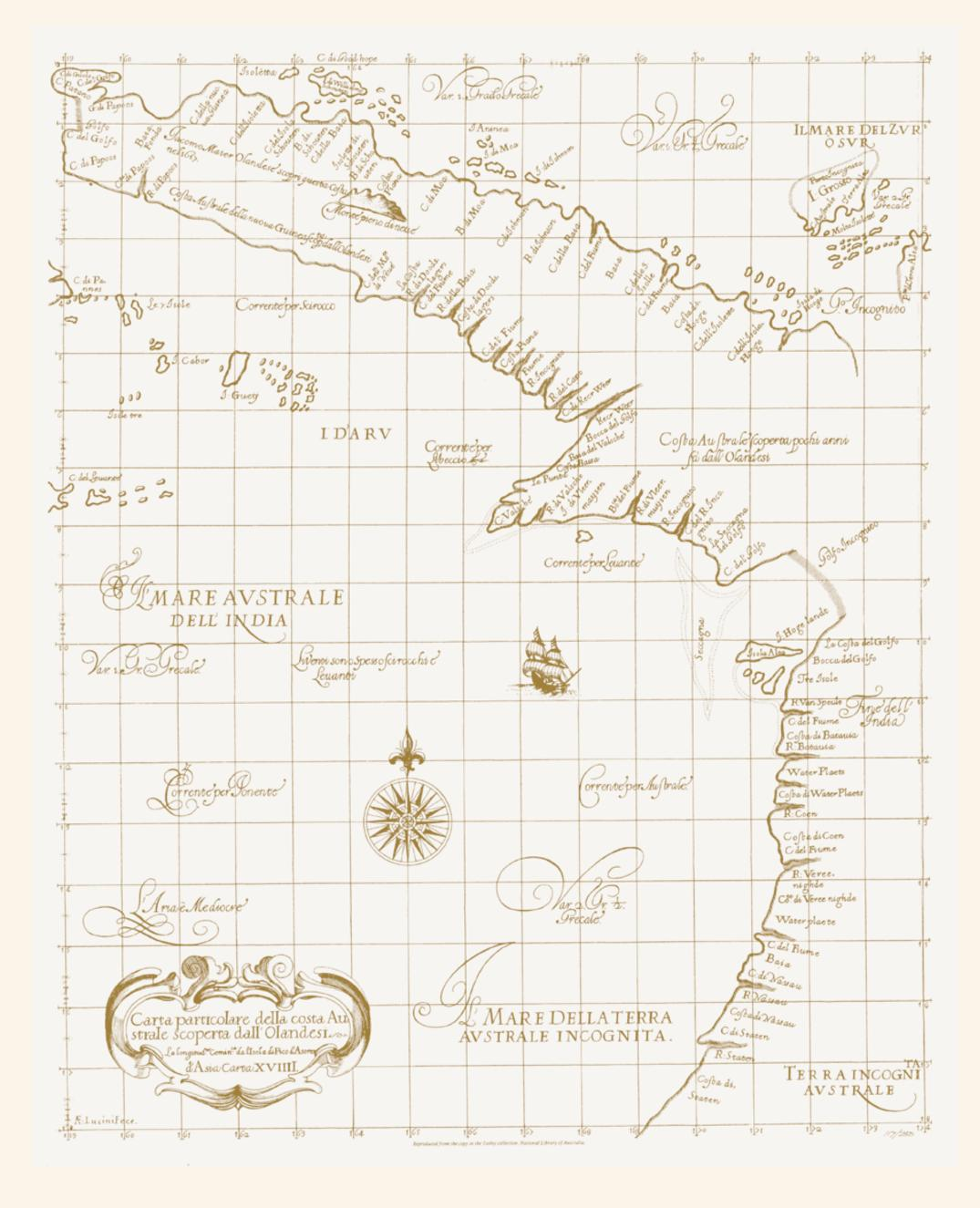


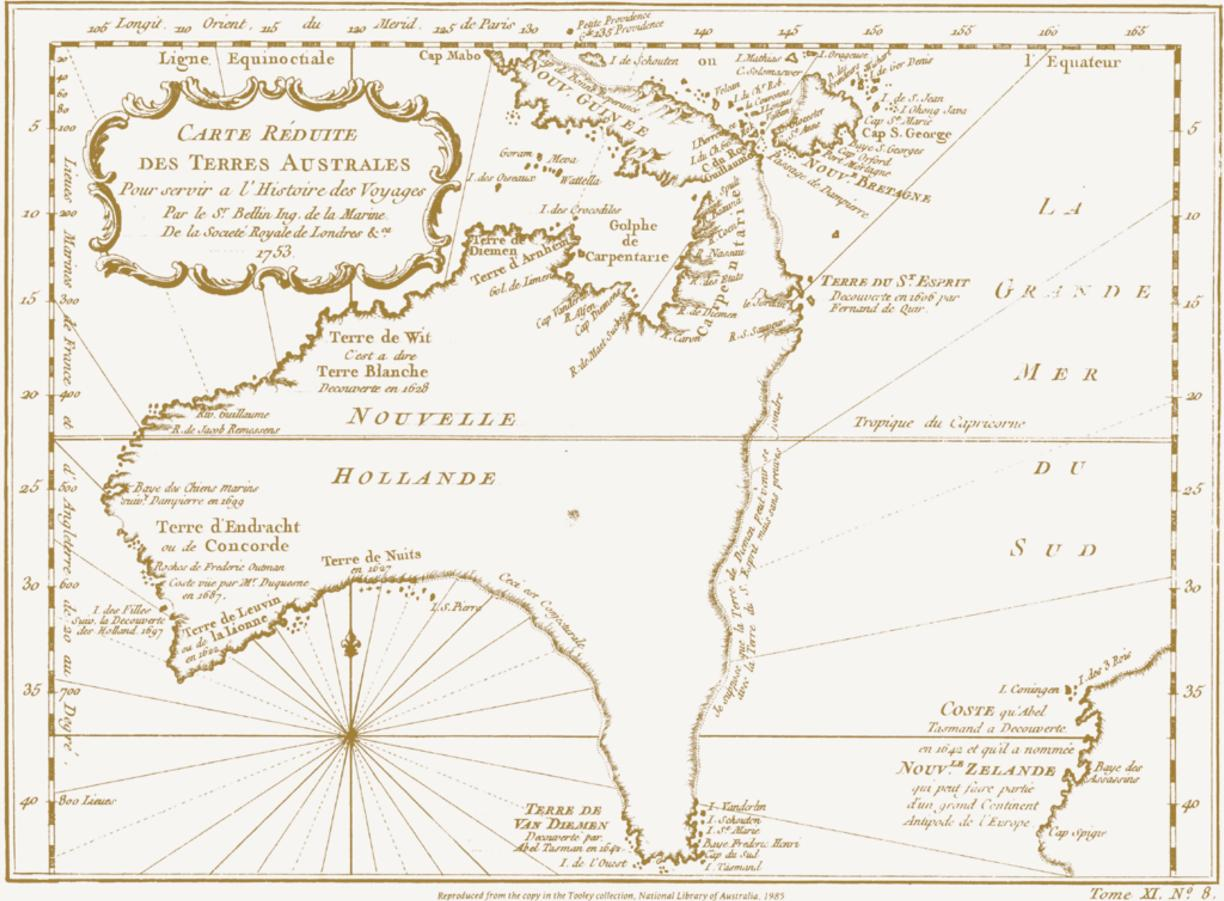
NEW HOLLAND, by Saml. Thornton showing the west coast of Australia with inset of Sharks Bay by William Dampier, 1701.



NOUVELLE HOLLANDE, by M. Bonne. This french drawn chart depicts nearly all cartographic information derived from Cook's voyages relating to Australia.

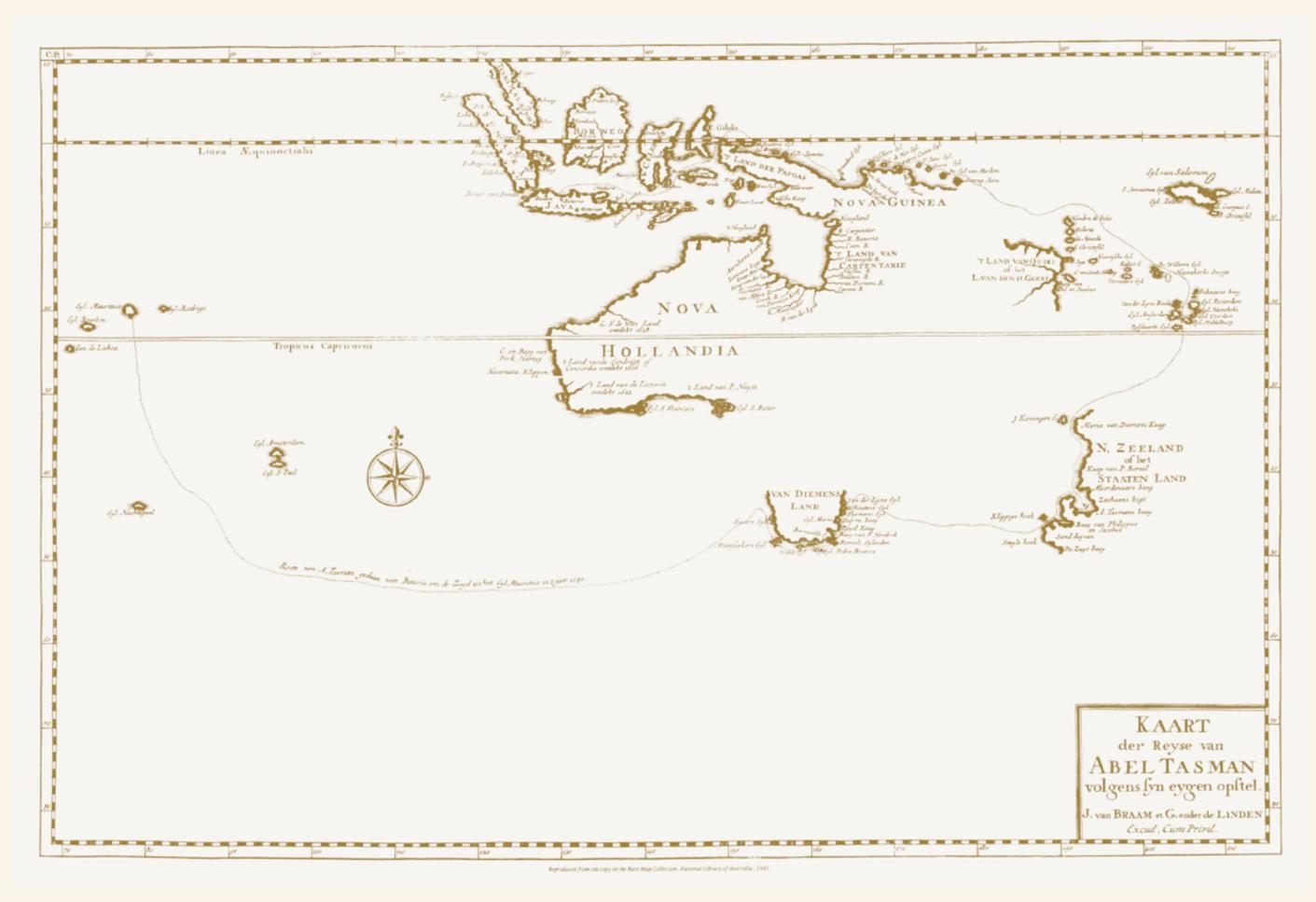


COSTA AUSTRALE, by Robert Dudley. Based on information from early Dutch voyages shows the west coast of Cape York Peninsular.



Reproduced from the copy in the Tooley collection, National Library of Australia, 1985

TERRES AUSTRALES, by J. N. Bellin is based on Tasman and shows Australia pre-Cook with New Guinea, Australia and Tasmania as one continent.



TASMAN'S VOYAGE, by Francois Valentyn shows the track of Abel Tasman's voyage in 1642 and includes Van Diemen's Land and New Zealand.